∞

SAVING LIVES **CHANGING** LIVES

/ Field Office

1 Warehouse

->- Sea Route Open

->- Sea Route Closed

Refugee Camp

Transit Camp

Port with Restricted Access

Port Open

Port Closed

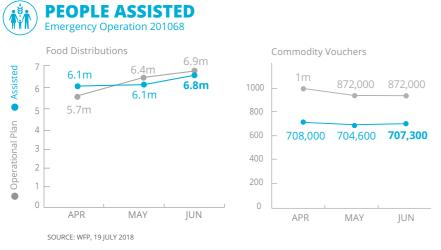
Road with Restricted Access


Closed Road

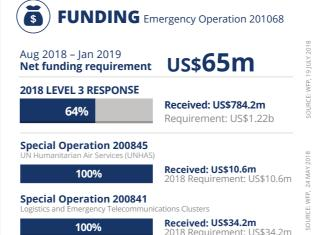
---- UNHAS Route

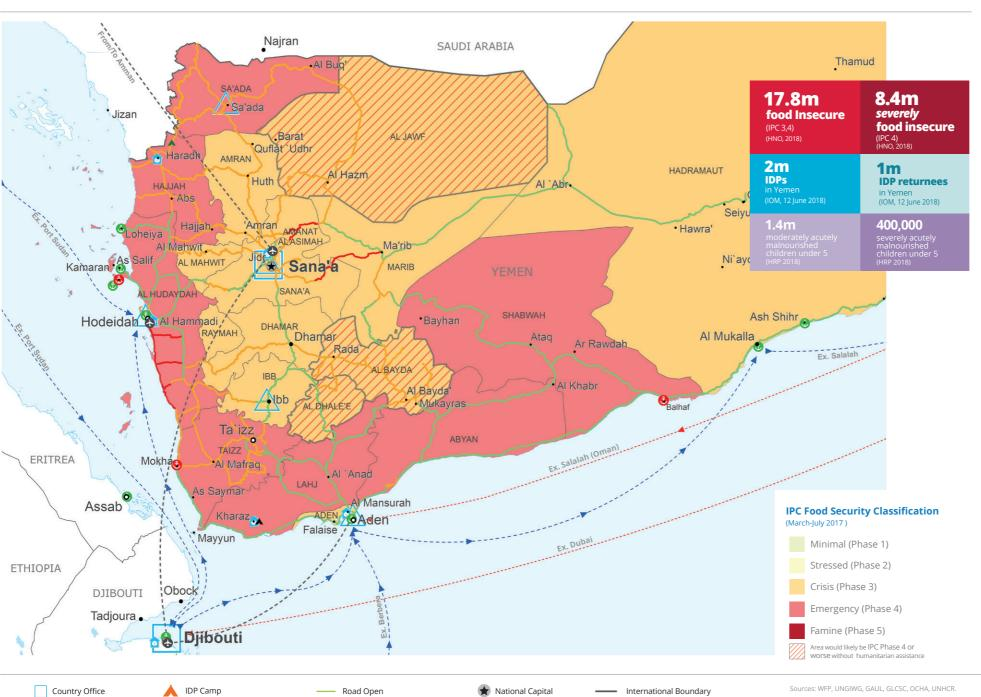
UNHAS Connection

Yemen









Major Town

Small Town

Intermediate Town

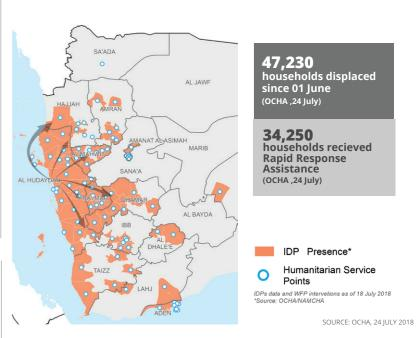
— Governariate Boundary

Surface Waterbody

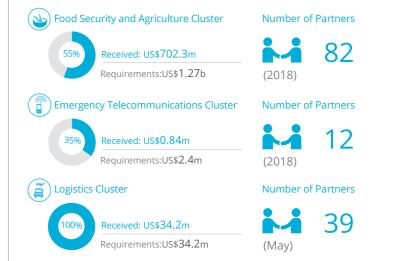
River

HODEIDAH CRISIS

New Displacement as of July 2018



WFP LED & CO-LED CLUSTERS



UN Humanitarian Air Service (UNHAS)





www.wfp.org/countries/yemen



The designations employed and the presentation of material in the map(s) do not imply the expression of any opinion on the part of WFP concerning the legal or constitutional status of any country, territory, city or sea, or concerning the delimitation of its frontiers or boundaries.

© World Food Programme 2018.

2A (=) Emergency Operation 201068

http://documents.wfp.org/stellent/groups/public/documents/ep/WFP284303.pdf

Produced by the WFP Operations Centre (OPSCEN) jointly with Country Office and Regional Bureau Cairo. This dashboard is based on best available information at the time of production. Future updates may vary as new information