SAVING LIVES **CHANGING** LIVES

Tadjoura_

Country Office

1 Warehouse

->- Sea Route Open

→ Sea Route Closed

Djibouti

Refugee Camp

Port Open

Port Closed

--- Road Open

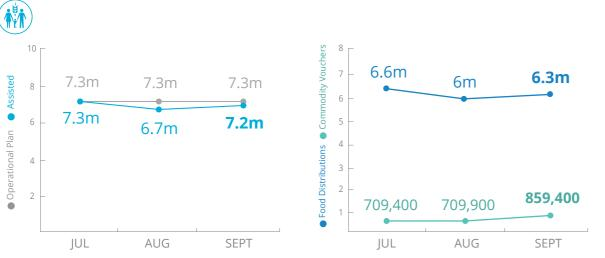
Closed Road

---- UNHAS Route

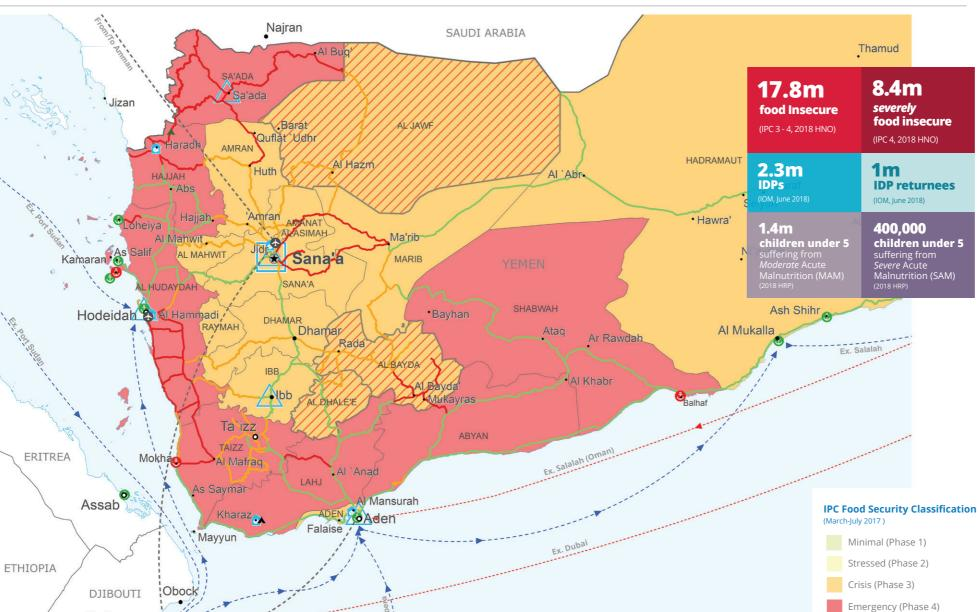
UNHAS Connection

Road with Restricted Access

Yemen







National Capital

Intermediate Town

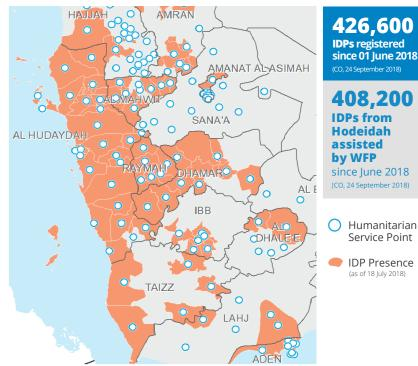
Major Town

Small Town


— International Boundary

— Governariate Boundary

HODEIDAH CRISIS



WFP LED & CO-LED CLUSTERS



UN Humanitarian Air Service (UNHAS)



SOURCES: OCHA FTS, 31 OCTOBER 2018; CLUSTERS, 31 OCTOBER 2018



IASC LEVEL 3 EMERGENCY SINCE 1 JULY 2015

For more information, see the SITUATION REPORT and COUNTRY BRIEF www.wfp.org/countries/yemen



http://documents.wfp.org/stellent/groups/public/documents/ep/WFP284303.pdf

The designations employed and the presentation of material in the map(s) do not imply the expression of any opinion on the part of WFP concerning the legal or constitutional status of any country, territory, city or sea, or concerning the delimitation of its frontiers or boundaries.

© World Food Programme 2018.

Sources: WFP, UNGIWG, GAUL, GLCSC, OCHA, UNHCR.

Famine (Phase 5)

Area would likely be IPC Phase 4 or worse without humanitarian assistant

2A (=) Emergency Operation 201068

Produced by the WFP Operations Centre (OPSCEN) jointly with Country Office and Regional Bureau Cairo. This dashboard is based on best available information at the time of production. Future updates may vary as new information