Country Office

/ Field Office

1 Warehouse

->- Sea Route Open

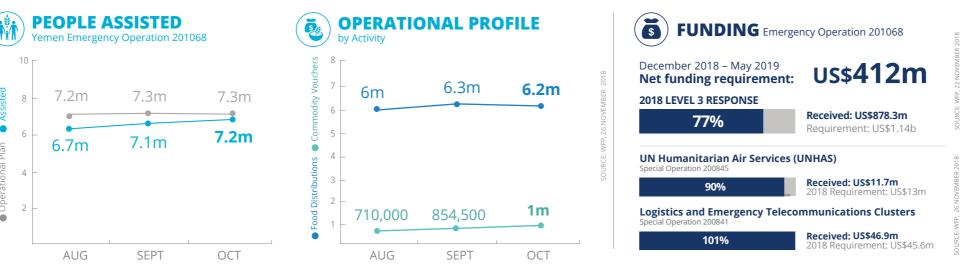
→ Sea Route Closed

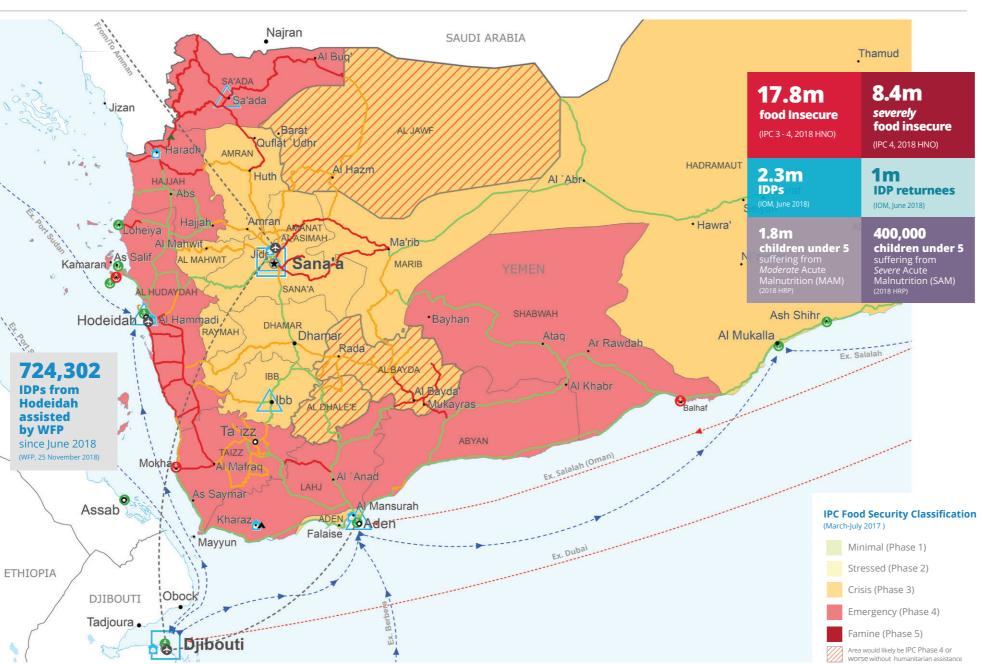
Refugee Camp

Port Open

Port Closed

Yemen





National Capital

Intermediate Town

Major Town

Small Town

International Boundary

— Governariate Boundary


Road Open

Closed Road

---- UNHAS Route

UNHAS Connection

Road with Restricted Access




2019 Level 3 Response: US\$1.83bn (21% increase)

Monthly Scale-up

Monthly Scale-up Funding Requirements: US\$176m (40% increase)

WFP LED & CO-LED CLUSTERS



UN Humanitarian Air Service (UNHAS)



WFP LEVEL 3 EMERGENCY SINCE 03 JULY 2015

IASC LEVEL 3 EMERGENCY SINCE 1 JULY 2015

For more information, see the SITUATION REPORT and COUNTRY BRIEF www.wfp.org/countries/yemen



2A (=) Emergency Operation 201068

http://documents.wfp.org/stellent/groups/public/documents/ep/WFP284303.pdf

The designations employed and the presentation of materia in the map(s) do not imply the expression of any opinion on the part of WFP concerning the legal or constitutional status of any country, territory, city or sea, or concerning the delimitation of its frontiers or boundaries.

© World Food Programme 2018.

Sources: WFP, UNGIWG, GAUL, GLCSC, OCHA, UNHCR.

Produced by the WFP Operations Centre (OPSCEN) jointly with Country Office and Regional Bureau Cairo.
This dashboard is based on best available information at the time of production. Future updates may vary as new informat